



Markets

Villages

• Calella Llafranc

• Tamariu Palafrugell

• Begur Pals

Peratallada Palamós

Platja d'Aro Estartit - Les Medes

Aiguamolls GironaUllastret Besalú

La Bisbal

Music / Fairs / Festivals

Festival Cap Roig
 Festival Porta Ferrada

Feria del Circo
 Feria del "segar i el batre"

• Feria dels Indians Popular Festivals

Sports

Golf Horse Riding

Kayacs Coastal paths

Diving Greenway

Sea swimming lanes

Museums

Cork museum
 Fundación Josep Pla

Fishing museum
 Dalí

· Iberian Settlement of Ullastret

Empuries Ruins



Mercats Setmanals



MERCADOS SEMANALES / MARCHÉS HEBDOMADAIRES / WEEKLY MARKETS / WEKELIJKSE MARKTEN / WOCHENMÄRKTE



Dilluns / Lunes / Lundi / Monday / Maandag / Montag

Torroella de Montgri, Blanes, Cadaqués, Olot, Santa Coloma de Farnés,

Dimarts / Martes / Mardi / Tuesday / Dinsdag / Dienstag
Palamós, Besalú, Pals, Castelló d'Empúries, Lloret de Mar, Verges

Dimecres / Miércoles / Mercredi / Wednesday / Woensdag / Mittwoch
St. Antoni de Calonge, Begur, Banyoles, Cassà de la Selva, Llançà,

Dijous / Jueves / Jeudi / Thursday / Donderdag / Donnerstag L'Estarit, Figueres, Llagostera, Tossa de Mar, Vidreres, Calonge

Divendres / Viernes / Vendredi / Friday / Vrijdag / Freitag La Bisbal, Port de la Selva, Platja d'Aro, Portbou

Dissabte / Sábado / Samedi / Saturday / Zaterdag / Samstag Girona, Empuriabrava, Vic, Ribes de Freser, Ripoll

Diumenge / Domingo / Dimanche / Sunday / Zondag / Sonntag
Palafrugell, Camprodon, L'Escala, Roses, Puigcerdà, St. Feliu de Guixols.



CALELLA DE PALAFRUGELL





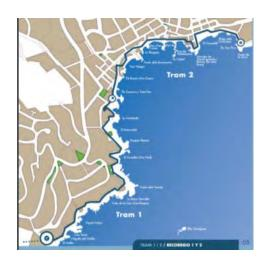




An ancient fishing village formed by several coves that still preserve their charm, Calella de Palafrugell is one of the few places on the Costa Brava which still preserves the charm of the villages of the area before the arrival of mass tourism, with narrow streets, steep tiled roofs and some traditional two-floor fishermen's dwellings.

This ancient fishing village is on a rocky coastline sprinkled with small coves to the north of the Castell - Cap Roig natural area and ideal for walking or cycling, with the coastal and tourist village of Llafranc to the north.

In the summer, the Cap Roig Botanical Gardens hold the Cap Roig Music Festival and also the Cycle of Summer Concerts in the Church of Sant Pere, organised by the Joventuts Musicals de Palafrugell. The annual 'Habanera' meeting, which gathers thousands of people on the beach of Port Bo is one of the best-known events in the area.







FESTA MAJOR 29 de Juny CALELLA DE PALAFRUGELL













CALELLA DE PALAFRUGELL



Habaneras





Habanera Festival in Calella

The habanera festival is held at Port Bo beach in Calella on the first Saturday in July. The festival has now become a point of reference in Catalonia and one of the major events of its kind in the whole of Spain.

Other recitals

During the summer months, various habanera recitals are programmed on the beaches and in Palafrugell.

Check out the entertainment guide for more information.

We recommended you to enjoy a habanera recital accompanied by a good "cremat" (hot rum drink).



TICKETS:

The localities for the Port Bo Square are available on http://www.havanerescalella.cat/en/



CALELLA DE PALAFRUGELL Sa Perola



Sa Perola, Calella and the fishing in Palafrugell





This early 19th-century building was a community installation for the fisherman of Calella used fo dyeing the cotton nets and thus ensuring that they lasted. Sa Perola was also a traditional meeting place for the fishermen, particularly in winter. The heat of the boiler was a good enough reason to go there for a tea-time snack or for enjoying a good chat.

At the end of the 1930, nylon was introduced and the old cotton nets were gradually replaced by this new material and the building fell into disuse.

The building, still in perfect condition, was handed over to Palafrugell town Council in 1986 by the Confederation of Fishermen of Calella for public use. Since then, it has been home to the Tourist Information Office of Calella.

The visits to Sa Perola are free and can be done in the opening hours of the Tourist Information Office. For any questions please call 00 34 972 30 02 28.




CALELLA DE PALAFRUGELL



The Botanical Gardens of Cap Roig

Los Jardines de Cap Roig



TIMES

April to Sep., from 10 a.m. to 8 p.m. Oct. to March, from 10 a.m. to 6 p.m.

Closed from 4 pm onwards during the Festival.

No entry is allowed less than 1 hour before closing.

PRICES

General ticket: €10 Discounted ticket: €5

OAPs, TR35C members and university students without Carnet Jove.

Guided tours

Colleges: €30

General public (aged 16 and over): €2

CaixaBank customers: €1

Located between the towns of Palafrugell and Mont-ras, in the county of the Baix Empordà (Girona), the Gardens of Cap Roig are a singular, unique space on the Mediterranean. Nature, art, culture and history unite in this 17-hectare enclave that holds nearly 1,000 botanical species from all over the world and sculptures by renowned Spanish and international artists. The open-air auditorium is the setting for one of the summer's most prestigious music festivals, the Gardens of Cap Roig.

The history of this space goes back to 1927, when the Russian colonel Nicolai Woevodsky, lover of drawing and architecture, and the English aristocrat and decorator Dorothy Webster, an archaeology and gardening enthusiast, were searching on the Costa Brava for a place to live and to build their dream.

After years of effort and work, they succeeded in creating this singular space where nature and calm reign. The couple rest, as they wished, in one of the most beautiful corners of this spot. The castle and its gardens are today their legacy.

In 1969 the Woevodsky's ceded the entire property in exchange for a guarantee that its landscape and architectural patrimony would be conserved. Both the sculpture park, with works by major contemporary masters, and the Gardens of Cap Roig Festival, which brings together major names of the international circuit, convert this idyllic setting into a landscape and tourist reference of the Costa Brava.

Jardí Botànic: + Info










Calella de Palafrugell



Sant Roc's neighbourhood festivity







CALELLA DE PALAFRUGELL



Festival Cap Roig



Discover the experience of Cap Roig Festival

The origins of the Cap Roig' Castle and its Botanical Gardens date back to 1927, when Russian Colonel Nicolai Woevodsky, who was keen on drawing and architecture, and his wife, the English aristocrat Dorothy Webster, decorator and amateur archeologist and gardening, left behind her court life in London to settle down and make true her fondest dream in this unique place located in a special enclave by the sea. A place prevailing in nature and calm.

Currently, the doctrine and its legacy are remaining alive thanks to the commitment of the Obra Social "la Caixa" to the conservation of the environment and the preservation of landscape and architectural heritage.

Surroundings

Our open-air stage with a 2,118 spectator capacity plays host to the world's best musical artists in a spectacular natural setting spread over 17 hectares in front of the sea in one of the Mediterranean region's most important botanical gardens.

How to get here

GPS LOCATION:

Latitude: 41°52'36.99"N Longitude: 3°10'37.51"El Jardí Botànic de Cap Roig

Camí del Rus. s/n

17210 Calella de Palafrugell Palafrugell - Mont-ras

Location of the Cap Roig Gardens

Considered one of the best botanic gardens in the Mediterranean, where the region's most characteristic plant species mix with trees and plants from every continent and blend, on the edge of the sea, with the beautiful natural landscape of the Costa Brava.

Located between the municipal areas of Palafrugell (10 hectares) and Mont-ras (7 hectares) in the county of Baix Empordà (Girona), the gardens are a unique space. Nature, art, culture and history come together in this 17hectare enclave home to over a thousand plant species from all over the world, as well as sculptures by renowned national and international artists. All of this makes Cap Roig one of the most highly valued botanic gardens in the Mediterranean.



FESTIVA ITACA From March308 to July 7, 2024














+ Info: https://www.itacacultura.cat/



PALAFRUGELL LLAFRANC











Llafranc travels astride tradition and modernity. A popular and prestigious destination for over 50 years, the fine sandy bay surrounded by a pleasant esplanade going as far as the port is topped by the Church of Santa Rosa de Lima with a Roman wine press alongside it and the Cape of Sant Sebastià to the north. Here we find the best views on our coastline, as well as a monumental complex formed by the Lighthouse of Sant Sebastià, the Watchtower, the Hermitage and a restored Iberian village.

It is also a good place to take the coastal path towards Tamariu, passing Cala Pedrosa, or to go down in search of the Dolmen of Can Mina dels Torrents.

Special activities include the 'Habanera' singing in Llafranc on the first Saturday in August and the Mercat Boig (mad market) on the first Saturday in September.





Far de Sant Sebastià

Monumental Complex of Sant Sebastià de la Guarda - Llafranc













The Monumental Complex of San Sebastian de la Guarda is testimony to the occupation of a position for, at least, 2,600 years. You can visit an Iberian (VI centuries BC) recently established and marked, a watch tower of the fifteenth century (Cultural Asset of National Interest), a chapel and hospice of the eighteenth century and nineteenth-century lighthouse. Although the summit of a mountain with cliffs overlooking the sea and one of the best views of the Costa Brava and if a clear day the view extends to the Pyrenees.

The watchtower (XV) The tower was to monitor the coastal zone function to protect it from possible invasions corsairs and pirates, very common during the fifteenth and sixteenth centuries. That's why it was built in a strategic location (on top of a cliff 165 m high) which could be spotted from a wide coastal strip. Over more than 550 years of history of the building, there have been several reforms in 1441 was to authorize its use as a chapel, this function of religion is probably the reason for its irregular shape, in a semicircle (apse) of the banda banda the east and west line, has also been modified openings have improved access between the floors and pavements. However, very well preserved the original atmosphere.





Watchtower of San Sebastián de la Guarda

Interior tour of the tower
Art exhibition inside
Roof access
Loan of binoculars to observe the landscape
Admission: € 2. Reduced admission: € 1. Children under 12 free

Sant Sebastià de la Guarda Heritage and Landscape Center

Information booth
Exhibition space
Audiovisual on the Mount of San Sebastián
Start of the "Route of the Viewpoints"
Free entrance
Paseo de Miradores de Sant Sebastià de la Guarda

Timetable

From 9 to 18 April, 23, 24 and 30 April and from 1 May to 17 June:

Tuesday to Saturday from 10 am to 1 pm and from 4 pm to 7 pm.

Sundays and public holidays from 10 am to 2 pm (closed on Mondays except Easter Monday, open free of charge from 10 am to 2 pm, due to the Vote of the Town).

From 18 June to 11 September:

Monday to Sunday from 10 am to 1 pm and from 5 pm to 8.30 pm.

From 12 to 18 September:

Tuesday to Saturday from 10 am to 1 pm and from 4 pm to 7 pm.

Sundays and public holidays from 10 am to 2 pm (closed on Mondays)

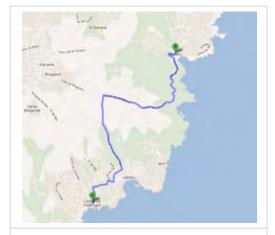
Rest of the year open to groups by prior arrangement by calling 972307825



PALAFRUGELL TAMARIU







Camping a Tamariu 6 km

The smallest and wildest, but also as pretty or the prettiest of the coastal villages.

Located in the north of the municipality amidst rocks and vegetation, Tamariu is formed by a main beach of coarse sand with the Liris cove to the south, where there is a centenary clochan, and the Aigua dolça Cove to the north, formed by rocks. If we follow the coastline by sea (in a canoe, boat or swimming) or by road (the coastal path doesn't pass this section) we come to the pretty cove of Aigua Xelida. And if we take the coastal path southwards from the Liris cove, we will come to Cala Pedrosa, where there is also an ancient clochan. Every first Saturday in September 'Habaneras' are sung on Tamariu's main beach.








PALAFRUGELL Market









Daily market

Daily market from Tuesday to Saturday from 08.00 to 13.00, is located in Carrer Pi i Margall in Palafrugell, next to Plaça Nova (near the church).

You can enjoy an open-air fruit, vegetable and flower market, a covered meat market with assorted food products and a covered fish market.

Weekly market

The weekly market is held on Sundays all along Carrer Pi i Margall and the town centre, from 08.00 to approximately 13.30.

In addition to food products (fruit, vegetables, meat and fish), you will find all kind of stalls with clothes, shoes, electronic products, music, toys, etc.



PALAFRUGELL Cork Museum





The New Cork Museum has different rooms where you can gain a broad knowledge about cork and its environment, its people, handling and manufacturing, wide range of cork products and other aspects.

The museum has permanent exhibition galleries and temporal exhibitions, a wide audiovisual room, a shop and other areas.

MUSEU DEL SURO

Placeta del Museu, s/n 17200 Palafrugell Tel: 972 30 78 25

www.museudelsuro.cat

TIMETABLES:

From September 12 to June 17:

Tuesday to Friday, from 10.00 a.m. to 1.00 p.m. and from 4.00 p.m. to 7.00 p.m.

Saturday from 10.00 a.m. to 2.00 p.m. and from 5.00 p.m. to 8.00 p.m.

Sundays and holidays (except Monday holidays), January 5, May 1, December 24 and 31 from 10.00 a.m. to 2.00 p.m.

Closed every Monday, December 25 and 26, January 1 and 6

From 18 June, July, August and from 1 to 11 September:

From Monday to Saturday from 10.00 to 14.00 and from 17.00 to 20.00 h.

Sunday from 10.00 a.m. to 2.00 p.m.





PRICE

Single tickes 3 €
Reduced ticket 1.5 €





Spring Festival From May 13 to June 5, 2023





During the Pantecost weekend, you can enjoy all sort of activities like street handcraft markets, concerts, children's games, exhibitions.

The highlight of the festival is the Costa Brava Carrousel wich is an exhibition of floats and comparsas made by local people and from Catalunya and takes place on Whit Sunday along main streets of the town. Events' program







Revetlla de Sant Joan 🗦 a Palafrugell





PALAFRUGELL Flors i Violes



26 to 28 April 2024



Spring

When the spring and the good weather comes and the flowers are in bloom, you are welcome to stroll about Palafrugell and its patios(privates and publics) artistically decorated with flowers, listening to the concerts, gastronomic tastings based on flowers and herbs. http://www.florsivioles.cat/









Modernist Water Tank - Can Mario





From 24 June, July, August and from 1 to 11 September:

From Tuesday to Saturday from 11.00 to 1.30 pm and from 5.30 pm to 8.00 pm

Sundays from 11.00 am to 1.30 pm.

HOLY WEEK

Friday April 7, Saturday April 8 and Sunday April 9 from 11.00 a.m. to 1.00 p.m.


CHRISTMAS

Saturday 23 and 30 December, from 11.00 a.m. to 1.00 p.m. and from 4.30 p.m. to 6.30 p.m.

Sunday 24 and 31 December, from 11.00 a.m. to 1.00 p.m.

Closed every Monday, December 25 and 26, January 1 and 6

Rest of the year, to be agreed with prior reservation.



You could visit the water tank, from 1905, in the old Can Mario cork which factory, has become identifying symbol of Palafrugell. In 2000. because of declared popular initiative, it was ofNational Interest Cultural Heritage due to its structure and artistic value uncommon in this kind of construction

360° Panoramic views.

The Interpretation Center recently opened, shows the history of this iconic element and allows the visitor to gain access to the top terrace, 35 meters

high, via 182 steps and from where you will enjoy a privileged view of Palafrugell and Empordanet.

https://museudelsuro.cat/presentacio/




PALAFRUGELL Fundació Josep Pla





The Josep Pla Foundation was founded in 1973 when the author decided to donate his personal library and created the Fundació Privada Biblioteca Josep Pla, run by patrons who deal with its conservation and facilitate access for the interested public.

However, it was not until 1990 that the statutes drawn up by the Acta Fundacional were passed. In April 1992, Generalitat de Catalunya , (Parliament of Catalonia), Diputació de Girona , the Consell Comarcal del Baix Empordà (Baix Empordà County Council) and the Ajuntament de Palafrugell (Palafrugell Town Council) committed themselves to collaborate economically so that the statute's goals could be acheived that is to promote, motivate and facilitate the reading and the studying of Josep Pla's literary and journalistic work.



https://fundaciojoseppla.cat/

Josep Ma





Ruta Josep Pla - Sant Sebastià

Josep Pla route is a tourist and cultural itinerary designed by Fundació Josep Pla (Josep Pla Foundation) in order to introduce the readers to the diverse places associated with the author in Palafrugell and the municipality. The route leads through the centre of the town: Josep Pla's birthplace in Nou Street (currently the foundation head office), the house where he lived, Nova square- vital centre of the Palafrugell life even nowadays, and then continues along the seaside to the places that fascinated the author from the very first moment and did so for the rest of his life: Tamariu, Sant Sebastià, Llafranc, Calella... The route finishes at the Llofriu cemetery.

Fundació Josep Pla (Josep Pla Foundation) also offers a variety of monographic literary routes that will give you a deeper insight into the history, the community and the landscape of our municipality depicted in the books. Please enquire about these new routes: Josep Pla Route in Palafrugell, Josep Pla Route in Calella, in Sant Sebastià, Pals, Tamariu and Llofriu.

And if you are interested, the Josep Pla, cuisine and landscapes programme gives you the opportunity to taste a typical meal from the Empordà area right after the walk.




https://fundaciojoseppla.cat/es/ruta-josep-pla/

Josep Plan







La Ruta Josep Pla es un itinerario diseñado por la Fundación para dar a conocer a los lectores de la obra de Pla, lugares significativamente "planianos" de Palafrugell y su municipio. La Ruta tiene un recorrido marcado por las referencias biográficas y literarias del escritor.


La visita incluye la introducción a la Fundació y un itinerario que recorre parte del camino de ronda de Calella de Palafrugell a Llafranc. En primer lugar se visita la Fundación Josep Pla (Carrer Nou, 51) donde se recibe información sobre los objetivos de la entidad y los servicios que presta. A continuación, el visionado del audiovisual "Josep Pla, viatger" (subtitulado) presenta la vida y obra del escritor a partir de sus viajes como corresponsal y reportero. Seguidamente, hay que desplazarse en coche hasta Calella donde empieza el paseo literario.

La Ruta Josep Pla a Calella de Palafrugell es un itinerario monográfico a través del cual se conoce el fuerte vínculo del autor con el que fue un pequeño pueblo de pescadores, donde el escritor veraneaba desde su infancia con su familia. Es un recorrido a orillas del mar paseando por las playas del Port Bo, Calau, Malaspina, Canadell y el camino de ronda hasta la Marineda.

"El veraneo en el Canadell es crepuscular -familiar. Es un barrio de Calella. Hay una playa formada por una riera, como todas las playas, enmarcada por unas casitas con un jardincillo delante, cerrado por una verja. Parecen dibujos de niños. Estas casas son propiedad de algunas familias acomodadas de Palafrugell. Todo el mundo se conoce."

Josep Pla. El cuaderno gris.

https://fundaciojoseppla.cat/es/ruta-josep-pla/





Accessible route though the historic Palafrugell center



If you want to visit the historic centre of Palafrugell in a wheelchair, you can follow the following itinerary. You can get by car to the public parking at Carrer d'Anselm Clavé (free all year except for July and August) where there are several spots for reduced mobility.

From here, take the passage to join Carrer de les Quatre Casas. After crossing Carrer de la Caritat, all the area is pedestrian. Once at Carrer de Cavallers, follow it to Plaça Nova, the neuralgic centre of Palafrugell. Very close from there you can find the accessible public toilets from the library and the theatre.

Afterwards you can take Carrer Pi i Margall up, where every morning (except for Mondays) there's the daily market. Once passed the market, follow the same street till you fin Placeta del Museu on you right. There you have the entry to the Cork Museum, which is also accessible. At the same square there's the Contemporary Sculpture Can Mario Museum, from Vila Casas Foundation, and a modernist water tank that used to supply the water to the former cork factory located at the same place.

Then, you should take down the same Carrer Pi i Margall till you reach Carrer dels Valls on your right, which you should follow to arrive to Plaça del Priorat de Santa Anna, the square next to the church. Once in front of the church, go down towards Carrer Cavallers for a promenade between shops, or take Carrer Major to stroll around the narrow streets of the old town.

The way back to the parking can be made taking again Carrer de les Quatre Cases.











Network of Indian Municipalities: Plafrugell, Begur, ...



The Indians or Americans are all those men who achieved great wealth - or more modest fortunes - and returned to Catalonia to show that their American adventure had been a complete success.

When the Indians returned to Catalonia, the towns and cities had changed a lot. Throughout the 19th century farmland and pasture were developed and wide streets and houses were built. Many towns grew and changed thanks to the money of the Indianos, expanding towards the first maritime line.

Some of the Indianos invested their money in the construction of extensions. In the coastal towns, most of the Indianos had their houses built near the beach, but there were also those who built them in the old neighborhood, where there were old and ruined houses.





Today in and around Palafrugell you can see the street signs that honor some of those men and women who wanted to share with their fellow citizens part of the fortunes made overseas.

The route highlights these settings and others to reread an emotional page of the history of the heart of the Baix Empordà. The important legacy of the Americans that Palafrugell and its nuclei of Llofriu, Calella and Llafranc received between the 18th and 20th centuries, had philanthropic purposes to help the elderly - nursing homes and hospitals -, children - schools - and the souls of all - the church.

Unlike other municipalities, the origin of the Americans in Palafrugell is very varied since they made their fortune in countries like Cuba, Argentina, Guatemala, Chile or the United States, especially in New York.

+ Info: https://www.municipisindians.cat/c





Festa Major







Julivia Tourist Bus

From the 14th of July to the 24th of September

Visit the cultural sites in Palafrugell, enter the Cap Roig Botanical Gardens, go to the port of Llafranc through the promenade, go up the Sant Sebastià lighthouse for the best views of the coast, enjoy the beautiful Tamariu beach, and much more. The Julivia bus will bring you to all of them!

The bus offers will be able to enjoy a 90 minute tourist route, with departures from Palafrugell bus station at 9.30am, 11am, 12.30pm, 4pm, 5.30pm and 7pm. The ticket is valid for a full day. You can get on and off as many times as you want throughout the day.

For more information, can download and consult the "Julivia Bus" app that offers all the information about the route, schedules, stop locations, the town's history, and much more.

The Julivia bus follows this route, 6 times per day (3 in the morning and 3 in the afternoon): Departures from Palafrugell bus station - Palafrugell Centre - Camp d'en Prats - Parking Pl. Europa - Campings - Rotonda Pl. Dr. Trueta - Av. Joan Pericot - Barri St. Roc - Golfet beach - Cap Roig Hiking - Cap Roig Botanical Garden - Cap Roig Hiking - Golfet beach - Barri St. Roc - Port Bo - Passeig de la Torre - Rotonda Pl. Dr. Trueta - Llafranc - Cap de Sant Sebastià - Tamariu - Cap de Sant Sebastià - Llafranc - Rotonda Pl. Dr. Trueta - Campings - Parking Pl. d'Europa - Palafrugell bus station.

The prices: 1 day ticket: adults = $\le6,50$ / age 4 to 12 = ≤3 (0 to 3 three years old, free) You can purchase the tickets online at www.sarfa.com, in the tourist offices, the Sarfa bus station, the camping of Calella de Palafrugell or on the bus itself.







5

Càmping a Llofriu: 7 km



The town of Llofriu is part of the municipality of Palafrugell. It is surrounded by the Massif of the Gavarres.

The parochial church of Sant Fruitós, of baroque style, dates back to the 18th century.

The writer Josep Pla, who lived many years in a farmhouse in Llofriu, is buried in the cemetery.







LLOFRIU



From Camping to Llofriu 7,5km


19 August 2023













Weekly Market: Wednesday

Indians Fair: First weekend of September.

Begur, perched on a hill beneath the ruins of an 11th century castle. The castle was used as a watchtower throughout the medieval period and today affords exceptional panoramic views over the Empordà plain and the Mediterranean Sea. In the same old core of Begur can see the many homes of Indians (colonial style buildings, built by the 19th century begurenses migrated to "the Americas" to escape the economic crisis, and later returned with a large fortune).

Serval roads lead down from Begur to the beaches and coves in the area. We recommend a visit to the former fishing villages of Sa Riera, Sa Tuna, Fornells and Aiguablava.





Fira Indians a Begur



Begur: September 6, 7 and 8, 2024

The fair celebrates the strong connection between Cuba and Begur, which dates back to the large numbers of local people who emigrated to the island over the course of the 19th century. On their return to the town, those who had made their fortune in business built showy houses that still adorn the streets of Begur. Known as the "Americans", they aimed to recreate their Cuban lifestyle, while leaving behind a varied cultural legacy.

On the first weekend in september, Begur is transformed, recreating a period of history which left a profound influence on our town and on our identity. The streets and squares of Begur are the setting for a market featuring overseas produce, displays of traditional crafts, and musical performances. The Fair begins with an official opening conducted by political dignitaries and individuals associated with the world of the Indies.

A range of musical activities are scheduled over the course of the Fair. Caribbean rhythms guarantee fun and enjoyment for a demanding audience.

There are also plenty of traditional havanera songs, street shows and recreations of the colonial era. All of which is rounded off with a range of cultural activities: exhibitions, guided tours, interviews, conferences, documentaries and roundtable discussions, analysing and showcasing the legacy of the "Americans".

Fira d'Indians + Info







Begur en Flor



Begur: 17 to 19 May 2024

Begur en Flor is an event that celebrates spring and fills the streets with life, color and joy. One more year the streets, squares and corners of the municipality will be decked out with floral decoration, live musical performances, activities for all ages, contests, choir singing, guided tours... and much more!

+ Info: https://acitbegur.com/begur-en-flor/
















Esclanyà (Begur)

Càmping a Esclanyà: 5 km



The village of Esclanyà is a small nucleus that is part of the heritage of Begur.

It is structured around the church of Sant Esteve d'Esclanyà. The church contains typical elements of different periods of the Romanesque period since the 10th century, indicating the existence of an earlier temple.

The Esclanyà castle, popularly known as the Esclanyà tower, is a 14th century building. At present, the great rectangular ground tower, from Romanesque period, with some battlements on the north side, is preserved.







Esclanyà



Cactus Costa Brava (distance: 5km)





<u>Cactus Costa Brava</u> - cactus crops and greasy plants is a family company founded in Begur in 1982 by the Aldrich brothers.

Since then, more than 20 years have been dedicated to professionals and all those who are interested in the acquisition of all types of grease plants, as well as their cultivation and maintenance, offering a totally professional and efficient support.

Facilities located in Esclanyà in an area of more than 4,000 m2

Opening Hours

Monday to Friday from 9 to 13h and 15 to 18h

Saturdays from 9 to 13h

Sundays and holidays CLOSED

From 1 December to 7 de Sanuary: Saturdays CLOSED

Camí Vell de Begur nº1 17213, Esclanyà (Girona)

Tel: 972.19.53.69



http://cactuscostabrava.com/







PALS



Camping to Pals: 7'5 km



Walking through the narrow cobbled streets of the mediaeval town, by day or by night at any time of year, you will be surprised by the light of the ochre and golden colours reflected on the sandstone of the buildings. On your way through the town, you will come to the Town Square, the Visigoth tombs, the church, the castle, the Torre de les Hores, the town walls which you leave behind you along the way to the Josep Pla Viewpoint from where you can contemplate beauty and the sobriety of the Empordà Plain presided over by the Montarí Massif with the Medes Isles in the background.











D5 @G El Xiulet de Pals





El Xiulet de Pals offers guided tours to learn about the history of Pals, the rice fields, the rice mill and the most charming villages of the Empordà region







+ Info: https://www.elxiuletdepals.com

Aparcament d'autocars. C. Abeurador, s/n · 17256 Pals

Tel. 628 597 972 · info@elxiuletdepals.com





PERATALLADA

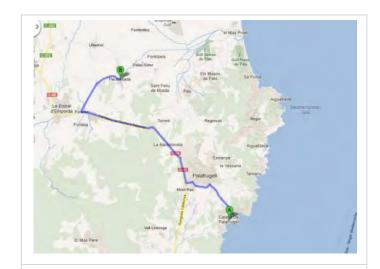






- Peratallada Herbs Fair.
- Habaneras.
- Main Festival.
- Medieval Fair.

https://www.visitperatallada.cat/



From Camping to Peratallada

The town of Peratallada is the point of contact of the hilly area of land Gavarres baix empodenesa of page, left the river Gorda. The village, which is declared a historic-artistic and cultural heritage of national interest (BCIN), is one of the most important centers of Catalonia's medieval architecture. In an extraordinary charm and beauty, retains its old feudal aspect, with narrow and winding, with numerous inlets and outlets, where the fortified castle with its Tower of Homage and Palau (s.XI-XIV) the walls (XII-XIII) and St. Stephen's Church (Romanesque early thirteenth century). It also emphasizes the great moat around the town, carved into the rock. The population is all of it based on the rock of sandstone, carved in various ways.



PALAMÓS

Camping to Palamós: 7 km







Carrer Major



Tapas and Canapés

We'd like to invite you to take a stroll through the old part of Palamós and enjoy a good street atmosphere whilst sampling some of the tapas and canapés on offer at the town's tapas bars. There is a wide variety of tapas, which are set out on the bar: brochettes, canapés, Iberian ham specialities, home-made specialities, and also traditional Basque-country dishes, washed down with a choice of drinks.



PALAMOS The fish auction













Palamós has a long maritime tradition and a bustling port. The arrival of the fishing boats into the harbour and the evening fish auction are attractive events.

ARRIV AL IN PORT OF FISHERMEN: From

Monday to Friday from 16:15 h to 17:30 $\,\mathrm{h}$

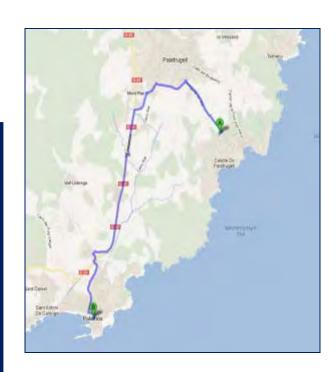
SELLING FISH IN THE FISH AUCTION:

From Monday to Friday from 16:30 h to

19:30h.

Free admission.

+ Info: https://confraria.cat/






PALAMOS



Fishing museum (distance:10 km)











Zona portuaria. Carrer del Moll, s / n - 17230 Palamós. / Tel.: 972 600 424

October to April

Tuesday to Friday: 10:00 a.m. to 1:30p.m. and from 3:30p.m. to 7:00p.m. Weekends and holidays: 10:30 a.m. to 2:00p.m. and from 4:00p.m. to 7:00p.m. Closed on January 1 and 6 and December 25 and 26. January 5 and December 24 and 31 open until 2:00p.m

May, June and September

Monday to Friday: 10:00a.m.to 1:30 p.m. and from 3:30 p.m. to 7:00p.m. Weekend and holidays: 10:30 a.m. to 2:00p.m. and from 4:00p.m. to 19:00p.m.

July and august

Monday to Sunday from 10:00 a.m. to 9:00p.m.

https://museudelapesca.org/

- €5.00: General admission
- €2.50: Reduced admission: Visitors under 16, students, people with reduced mobility and disabilities, retirees and groups (more than 10 people)
- €2.25: Reduced admission: Youth card and +25 card
- Free: Children under six, Friends of the Fishing Museum, ICOM Members, Museologist Association of Catalonia and teachers with "Carnet docent" showing valid accreditation card. Also free with the Super 3 Card
- Free entrance every first Sunday of the month, except July and August
- Prices of guided tours to the permanent exhibition+ entrance price
- 70,00€/group: Groups between 2 and 20
- 3,50€/per person: Groups from 21 people



PALAMÓS



Camping to Palamós: 7 km

Main festival

from 16 to 26 june 2023

+ info, programa











Platja d'Aro



Camping to Plajta d'Aro: 19 km





Platja d'Aro, is one of the main tourist centres along the Empordà coast offering visitors a wide range of leisure amenities, shopping opportunities, places to go and things to do.

The gastronomic offer brings all the flavours of the Mediterranean to the table so you can enjoy exquisite, surprising or traditional culinary sensations.

Shopping is transformed into large open air shopping centre with an extensive and diverse range of establishments with their own trends, style and personality.

The night reveals the most attractive, modern and cutting-edge venues with a young, attractive and modern spirit.







AQUADIVER Platja d'Aro Camping to Aquadiver: 19 km











+ info: https://aquadiver.com/es/inicio.html





L'Estartit & Medes Islands



From Camping to l'Estartit: 30 km







L'Estartit, a former fishing village now a major tourist centre due to its privileged location on the coast opposite the Medes Islands. A trip around this small archipelago is a "must" to admire the rugged crags and the beauty of the marine flora and fauna on the seabed.

✓ Weekly Market: Thursday.

✓ Main Festival: 26 July.

✓ Pirate Land Festival: third weekend in September.



Contact and reservations

Web NAUTILUS: $\underline{www.nautilus.es}$

E-mail: nautilus@nautilus.es

Telf: 972 751 489



Natural Park of the Aiguamolls de l'Empordà



distance from Camping: 56km







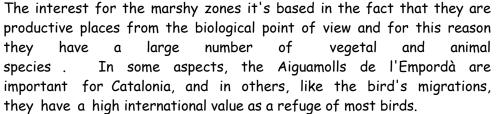




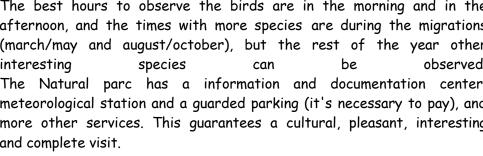


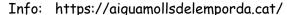


Located in the foothills of the Serra de Rodes to the north until the Fluvià Vell mouth to the south, it has a surface of 4783 ha. The conversion of the Aiguamolls to a Park dates from the year 1983 and it has legal protection. Actually it's the second most important park in Catalonia.



The best hours to observe the birds are in the morning and in the afternoon, and the times with more species are during the migrations (march/may and august/october), but the rest of the year other interesting species observed. The Natural parc has a information and documentation center, meteorological station and a guarded parking (it's necessary to pay), and more other services. This guarantees a cultural, pleasant, interesting and complete visit.





TIMETABLE:

Open every day from 9am to 4pm (winter) and from 9am to 6.30pm (summer).

You can check the schedule by phone.

Phone: 972 454 222



El Cortalet

Ctra. De Sant Pere Pescador km 13,6 17486-Castelló d'Empúries Tel. 972 45 42 22 Fax 972 45 44 74

pnaiguamolls@gencat.cat





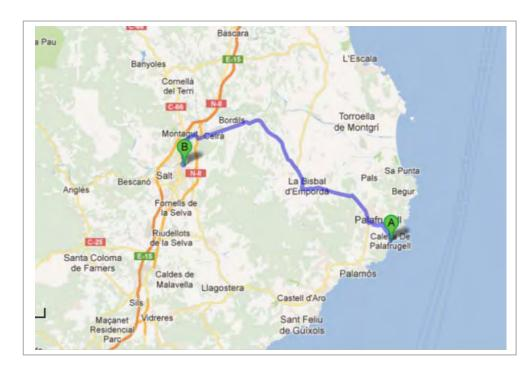
GIRONA








Camping to Girona: 46 km





GIRONA: THE WALL





WALL ITINERARY - GIRONA

Spectacular stroll along the path running around the ancient walls dating from Charlemagne (9th century a.d.) and early medieval times (14th-15th centuries a.d.) and bordering the historic centre on the east. This is certainly the ideal setting to enjoy spectacular views of the city.



The Walls of Girona has 4 hits. The two main ones are: Entrance near the Cathedral Entrance near Plaza Catalonia



GIRONA Flowers time



From May 11 to 19 2024









EXHIBITION OF FLOWERS, MONUMENTS, COURTYARDS AND GARDENS





https://www.gironatempsdeflors.cat



GIRONA



Girona Cathedral and Sant Feliu Basilica





The Cathedral and the Basilica of Sant Feliu are buildings dedicated to the worship of the Catholic community. Their long history has endowed them with a heritage of high cultural value that we make available to the visitor. Among the works to be highlighted we find the Tapestry of Creation (11th-12th centuries), early Christian sarcophagi (4th century), Gothic nave (the widest in the world), the Blessed's book (10th century), Now from I' Altar and Episcopal Chair (11th century).

Of different styles (11th-17th centuries), it preserves elements of the first Romanesque building (cloister, Carlemany tower). The most spectacular element is the nave, the widest fenced gothic space in the world.



Info: https://www.catedraldegirona.cat/



GIRONA: JEWISH QUARTER





BARRIO JUDIO GIRONA

Located within the Força Vella, the Jewish Quarter or Call is one of the city's most emblematic areas. It consists of a labyrinth of narrow streets and patios that have maintained their medieval atmosphere. It is one of the best preserved Jewish quarters in the world and clear evidence of the importance of the Jewish culture in Girona.








GIRONA



The Museum of Jewish History



Museum Admission Prices

Free admission to the Museum on the first Sunday of every month.

Standard individual admission fee: 4 €

Reduced admission fee: 2 €

Free admission children under 14.

The visit to the Museum begins with an explanation of the origins of Girona's Jewish community. The first families settled in the city as early as the 9th century, forming a community with its own life and identity. This gallery shows everyday items used by Girona's Jewish inhabitants and later found by archaeologists.

Jewish History Museum

The Museum entrance is in 8, Força street.

July and August: Monday to Saturday from 10 am to 7 pm, Sunday and public holidays from 10 am to 2 pm.

September to June: Tuesday to Saturday from 10 am to 6 pm; Monday, Sunday and bank holidays from 10 am to 2 pm.

Closed on January 1st and 6th, and December 25th and 26th.

+ Info: https://www.girona.cat/call/cat/index.php



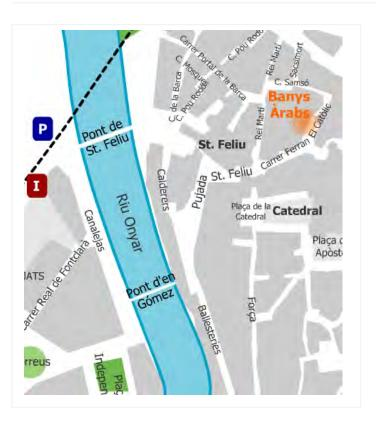
GIRONA: ARAB BATHS





A singular Romanesque construction (12th century) inspired by Roman baths, its most outstanding elements include the entrance, which was used as a changing room and relaxation area and is covered with a barrel vault, and the cupola covering the central pool, which is supported by slim columns with ornately decorated capitals.







GIRONA: ARAB BATHS



The Romanesque building was built in 1194. The work imitated the structure of the moslem baths wich were in style at the time, the building had to undergo repairs in 1294, due to the serious damage caused by the siege of 1283. The establishment was closed in the 15th century: since then, it was privately owned until it was occupied in 1617 by a capuchin convent which used it as a pantry, kitchen and laundry. The name of Arab baths became popular in the 19th century. Finally, the ancient baths became public property in 1929, marking the start of restoration work.

ADDRESS:

Ferran el Catòlic s/n 17004 Girona Tel. 972 19 09 69

TIMETABLE:


Monday to Saturday, from 10 am to 6 pm Sundays and bank holidays, from 10 am to 2 pm

ENTRANCE FEES:

Regular admission: 3 €

Reduced admission: 2 € (students)

+ Info: https://www.banysarabs.cat/





ULLASTRET



Camping to Ullastret: 16,5 km)



Ullastret, has a clearly medieval structure, with well-conserved defence walls surrounding a network of narrow streets. There is an 11^{th} century Romanesque church near an open square that is thought to be the site of a former castle enclosure.

Ullastret is renowned for the nearby Iberian settlement at Puig de Sant Andreu, one of the best-preserved archaeological sites from that period in all Catalonia.

Main festival: Sant Llorenç, 10 and 11





ESGLÈSIA DE SANT PERE D'ULLASTRET

Es troba situada al centre del nucli antic. La primera referència documental sobre un temple al poble d'Ullastret data de l'any 889, en època carolíngia. L'edifici actual, però, correspon a una edificació romànica del segle XI que ha sofert nombroses modificacions, especialment als segles XVI i XVIII. L'església és de planta basilical amb tres naus cobertes amb volta de canó i tres absis semicirculars coberts amb volta de quart d'esfera. Al seu interior és remarcable la decoració esculpida que es conserva en les impostes de l'arc toral, que es considera com una de les mostres d'escultura romànica més primitiva conservada a l'Empordà.



ULLASTRET Poblat Ibèric



The Iberian village of Puig de Sant Andreu d'Ullastret is the largest in Catalonia and, together with the neighboring village of Illa d'en Reixac, they formed a unique and authentic city. This was the capital of the Iberian tribe that the ancient authors called indigets.

Remains of occasional human occupation from the Chalcolithic period have been found in the site, but the first settlement with continuity was a town from the beginning of the Iron Age, specifically from the last quarter of the 7th century BC, of which only archaeological materials.

The first Iberian settlement dates from the first half of the 6th century BC and in the second half of this century it was fortified with a powerful wall reinforced by seven large towers. In the first half of the 4th century BC, the town expanded to triple the walled area. Its urban organization is typical of an oppidum, a fortified enclosure in height, with streets adapted to the slopes and irregularities of the terrain.

The town underwent several phases of redevelopment, of which the best known is the one corresponding to the moment of extension of the wall, which involved an important work of conditioning with which up to three terraces were enabled to implement new neighborhoods and build several large houses, belonging to aristocratic families. Several important public works are also known, like the temples and the cisterns, exponent of the complex social organization of the community. The town dominated a large area of which exploited its economic resources, especially agriculture and livestock, but also open pit mines and quarries. They traded with the nearby indigenous communities and, through the Greek settlement of Empúries, with Greeks and Phoenicians.

With the arrival of the Romans in the Iberian Peninsula, during the Second Punic War, a process of transformation began in the system of occupation and economic exploitation of the territory, leading to the forced abandonment of the site in the late third century or early second century BC.

In Carolingian times, almost a thousand years after the abandonment of the city, a castle was built at the top of the hill, of which remains of the wall and towers are preserved. A church dedicated to Sant Andreu was built on the remains of this castle, which dates from the second half of the 8th century and was abandoned in the middle / second half of the 10th century. XIII.



Adreça:

Puig de Sant Andreu, s/n - 17114 Ullastret Tel - Fax: 972 179 058

Horaris:

- Winter opening hours from 1 October to 31 May
- Tuesday to Sunday: 10 am to 6 pm
- Closed on Mondays
- Summer opening hours from 1 June to 30 September
- Tuesday to Sunday: 10 am to 8 pm
- Closed on Mondays

Entrada normal: 5,00 €

+ 65: 3,00€

+ Info: http://www.macullastret.cat/ca/



Palafrugell a Ullastret: 19 km



Museo Dalí



Figueres

(Camping a Figueres: 55 km)

https://www.salvador-dali.org/es/





OPENING HOURS AND DAYS

	PERIOD	TICKET OFFICE OPEN	
	1/1/2023 - 30/6/2023 and 1/9/2023 - 31/12/2023		
	Closed January 1 and Mondays except: April 3 and 10; May 1, 8 and 29; September 11	10:30 -17:10	
	1/7/2023 - 31/8/2023	9:00 - 19:15	
	Open every day		

TICKETS ONLINE*				
TICKET TYPES	PERIOD	PRICES	INCLUDES	DESCRIPTION
	01/01 - 30/06	17€	Dalí · Jewels exhibition	
GENERAL	01/07 - 31/08	20 €		
	01/09 - 31/12	17€		
	01/01 - 30/06	11 €	Dalí · Jewels exhibition	Students, pensioners over with the appropriate documentation.
REDUCED	01/07 - 30/09	13 €		
	01/10 - 31/12	11 €		
* We recommend that you always check the availability of tickets if you don't book online				

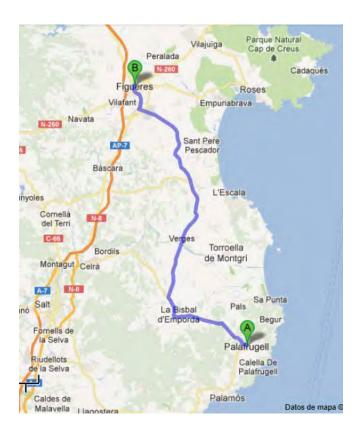
OFFICE: +1€ PER TICKET

ONLINE PURCHASE HAS ADVANTAGES: TICKET



Museo Dalí Figueres

(Camping a Figueres: 55 km)



Address :

Plaça Gala-Salvador Dalí, 5

E-17600 Figueres

Entrance: Plaça Gala-Salvador Dalí, 5

Exit: Calle Ma Angels Vayreda

Tel. 972 677 500



Comunicaciones:

- Aeropuertos de Girona, Barcelona y Perpiñán.
- Carretera: autopista AP7 (Barcelona-la Jonquera), salida Figueres o Nacional II (Barcelona-Francia). Dirigiros al centro de la ciudad.
- Tren: línea Barcelona-Portbou de <u>RENFE</u>, estación de Figueres. El Teatro-Museo está a 12 minutos andando.
- Bus: línea regular de la <u>SARFA</u>, estación de Figueres. El Teatro-Museo está a 12 minutos andando
- Taxis: delante de la estación de trenes y en la Rambla (centro ciudad).



Castillo Gala-Dalí



Púbol

(Camping a Púbol: 22'5 km)



OPENING HOURS AND DAYS

PERIOD	TICKET OFFICE OPEN		
15/3/2023 - 30/6/2023 & 11/9/2023 - 5/11/2023			
Closed: Mondays except April 3 and 10; May 1, 8 and 29	10:30 -17:15		
1/7/2023 - 10/9/2023			
Open every day			
6/11/2023 - 31/12/2023 & 1/1/2024 - 7/1/2024			
Closed January 1, Desember 25 and Mondays except September 11	10:00 - 18:15		
9/1/2023 - 14/3/2023	Closed		

TICKETS	PEROD	PRICE	DESCRIPTION
	01/01 - 30/06	9€	
GENERAL	01/07 - 31/08	10€	
	01/09 - 31/12	9€	
	01/01 - 30/06	7€	
REDUCED	01/07 - 31/08	8€	Students, Pensioners over 65 with the appropriate documentation. Owners of Carnet Jove (Euro <26).
	01/09 - 31/12	7€	Carrier Jove (Euro <26).

ONLINE PURCHASE HAS ADVANTAGES: TICKET OFFICE RATE +1€/PAX







+ Info: https://www.salvador-dali.org/ca/museus/castell-gala-dali-de-pubol/

Dirección: Plaça Gala Dalí E-17120 **Púbol-la Pera** Tel. 34 972 488 655



PORTLLIGAT




Salvador Dalí House

Camping a Portlligat: 80 km



The present Portlligat House-museum was Salvador Dalí's only fixed abode from 1930, the place in which he normally lived and worked up till 1982 when, upon Gala's death, he took up residence at Púbol Castle.

SEASON PRICES 1/1/2023 - 30/6/2023 & 1/9/2023 - 31/12/2023				
ONLINE TICKET PRICE*		PRICES	DESCRIPTION	
	GENERAL	15€		
HOUSE AND OLIVE GARDEN	REDUCED	9€	Students (up to 16 years-old with accreditation), pensioners over 65 with accreditation. Holders of Carnet Jove (Euro <26).	
	GENERAL	8€		
OLIVE GARDEN only	REDUCED	5€	Students (up to 16 years-old with accreditation), seniors citizens over 65 with accreditation. Holders of Carnet Jove (Euro <26).	
*TICKET OFF	ICE RATE +1	I€/PAX		



SEASON PRICES 1/7/2023 - 31/8/2023			
ONLINE TICKET PRICE*		PRICES	DESCRIPTION
	GENERAL	18€	
HOUSE AND OLIVE GARDEN	REDUCED	11€	Students (up to 16 years-old with accreditation), pensioners over 65 with accreditation. Holders of Carnet Jove (Euro <26).
	GENERAL	11€	
OLIVE GARDEN only	REDUCED	7€	Students (up to 16 years-old with accreditation), pensioners over 65 with accreditation. Holders of Carnet Jove (Euro <26).
*TICKET OFFICE RATE +1€/PAX			

PERIOD	TICKET OFFICE OPEN		
1/1/2023 - 8/1/2023			
Closed Mondays, January 1 and from 9/Jan to 10/Feb			
1/1/2023 - 18/6/2023 & 11/9/2023 - 31/12/2023	10:30 -17:10		
Closed: Mondays of February, March, November and December; June 12; October 2; December 25			
19/6/2023 – 10/9/2023	9:30 - 19:50		
Open every day			

DIRECCIÓN

Portlligat 17488 Cadaqués Tel. 972 251 015







Camping a Besalú: 67 km



Casco antiguo de Besalú

Situado en la comarca de la Garrotxa y declarado en 1966 Conjunto Histórico-Artístico Nacional por su valor arquitectónico

Este municipio reúne, en las callejuelas medievales que forman su entramado urbano, diversos ejemplos de la convivencia entre la comunidad judía asentada en la zona desde principios de la Edad Media y los ciudadanos que profesaban la religión cristiana. Muestra de esta convivencia son las iglesias de Sant Pere, Sant Vicenç, Santa Maria y Sant Martí, que se mezclan armoniosamente con vestigios de la cultura judía, como por ejemplo los miqwé, o baños judíos, y la tradicional estructura de las calles del call, o judería







BESALÚ MEDIEVAL





UN CAP DE SETMANA VIATJANT EN EL TEMPS

L'últim cap de semana d'Agost, Besalú torna mil anys enrere i el centre de la vila es transforma en l'antic comtat de Besalú oferint espectacle i record històric. Els carrers s'omplen de personatges que fan disfrutar als visitants amb les seves històries i actuacions: trobadors, músics, malabars, personatges de la cort, artesans, etc.

Amb l'entrada de 3 € pels adults i gratuïta pels menors de 12 anys, podran gaudir de desenes d'espectacles i tallers que envaeixen el centre històric, des del Pont Vell fins als marges del riu Fluvià. Grans i petits s'endinsaran en un món d'entreteniment i aprenentatge: autèntiques lluites medievals amb armes històriques, escoles de cavallers, oficis i arquers, mercats, abanderats, nombrosos personatges teatrals, músics antics... I no oblidem el carrer dels Atrapats.







LA BISBAL D'EMPORDÀ



(Camping a La Bisbal: 12 km)











TERRACOTTA MUSEU DE LA CERÀMICA

C. 6 d'Octubre, 99 Tel. 972 64 20 67

Setembre a Juny

Dimarts a divendres: 10 a 13h, i 16 a 19 h Dissabte: 10 a 14 h i de 16:30 a 19:30 h

Diumenges i festius: 10 a 14 h

Dilluns festius tancat

Juliol I Agost

Dilluns a dissabte: 10 a 14 h I 16:30 a 20 h

Diumenge: 10 a 14 h

Entrada 5 € Entrada reduïda 2,5 €

www.labisbal.cat

http://www.terracottamuseu.cat/

La bisbal és la capital de la comarca i un important centre terrisaire. Al conegut barri de l'Aigüeta s'hi pot trobar una variada oferta comercial lligada a aquesta activitat ceramista.

Des del punt de vista arquitectònic, destaquen especialment les voltes - construides a mitjan segle XIX i que conformen una successió de cases porticades - i el conjunt del nucli antic. D'aquest, esmentem la plaça Major, on hi ha l'esglesia de Santa Maria (s. XVIII) així com el carrer Call, lloc en es va establir la comunitat jueva a l'Edat Mitjana.

El castell de la Bisbal és un edifici de finals del s.XI i inicis del XII construit pels bisbes de Girona com a centre d'administració de les seves possessions.

- ✓ Mercat setmanal: Divendres.
- ✓ Fira del circ: Tercera semana de Juliol.
- ✓ Aplec de la sardana: primer diumenge de Juny.
- ✓ Festa major: del 14 al 18 d'Agost.



LA BISBAL D'EMPORDÀ Fira de Circ al carrer



14 - 15 - 16 July 2023

Camping a La Bisbal: 16'5 km

The Fira de Circ al Carrer de La Bisbal d'Empordà is a circus and street theater festival that fills the streets of the municipality with public throughout the third weekend of July. The will of the Fira is to offer in a single weekend a diverse program capable of enthusing and attracting audiences of all ages.

The Fira de Circ is an activity co-organized between the non-profit entity Fira de Circ and the Bisbal d'Empordà City Council.

The editions that have been held since 1996 are part of the second stage of the Fair, since it gathers the testimony of the Bisbalense entity Paufila, which at the beginning of the eighties organized the first two editions of it. This second stage began by endowing the project with its own identity, injecting it with enough energy for "La Fira" to have a secure future.









https://www.firadecirc.org/



Monells



Càmping a Monells: 22 km

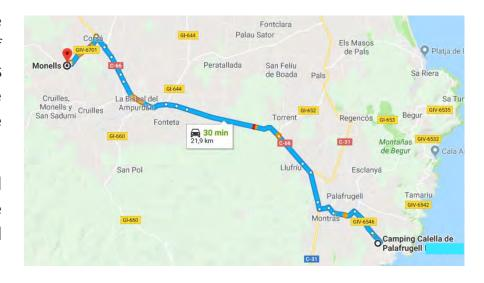






From the time of the Romanesque, parts of the walls and towers that surrounded the town and the castle are preserved.

Of Gothic style, we find the Oil square, the street of the Arcs and some large windows.





Ruïnes d'Empúries L'Escala



Camping to Empúries: 36 km





Empúries was the gateway of Greek and Roman culture to the Iberian Peninsula. This site preserves the remains of a Greek town - the colonial enclave of Emporion - and a Roman town - the former Emporiae - founded in the early 1st century BC on the foundations of a Roman military camp which had been set up during the previous century.

You should go and see the mosaics of the old stately homes, the sculpture of Asclepius and the imposing Roman Forum. The **MAC-Empúries** organizes very interesting guided tours.

The first excavations on the site began in 1908 and since then constant scientific recovery work has been performed.

Among the ruins of Empúries you can visit the Greek town, the Roman town and the archaeology museum.

During the summer there are dramatised visits and visits for families in different languages.

Timetable

- From February 16 to May 31: From Monday to Sunday, from 10 a.m. to 6 p.m
- From June 1 to September 30: From Monday to Sunday, from 10 a.m. to 8 p.m
- From October 1 to November 15: From Monday to Sunday, from 10 a.m. to 6 p.m
- From November 16 to February 15: From Tuesday to Sunday, from 10 a.m. to 5 p.m
- Special Easter hours: from 10am to 7pm. The museum ticket office closes half an hour before the venue closes.

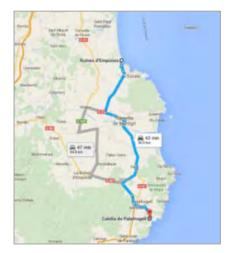


General admission: € 6 / Reduced admission: € 4

MAC Empúries
Puig i Cadafalch s/n - 17130 L'Escala
T. 972 77 02 08

+ Info: http://www.macempuries.cat/







SANT FELIU DE GUIXOLS



Festival Portaferrada



FESTIVAL DE PORTA FERRADA

The Festival de Porta Ferrada, born in 1958 in Sant Feliu de Guíxols, is the oldest summer festival in Spain. Unique in the Costa Brava for its wide range of artistic disciplines, features consolidated artists and new talents of the international and local scene.

Rooted in Sant Feliu de Guíxols, the festival permeates every corner of the Catalan village with the best cultural activities in an incomparable scenario to fully enjoy all their proposals. In the streets, squares and venues; music, theater, workshops and many more complementary activities become essential players in the summer of the town.



http://www.festivalportaferrada.cat/



MOW & THRESH FESTIVAL Sant Climent de Peralta









Camping to Sant
Climent de Peralta
12 Km

Until half a century ago, the haystacks and the haylofts were part of the everyday landscape of our surroundings. For years now, however, they have disappeared and we have been able to see that the agrarian transformation has had an impact not only on farm life, but also on our landscape. The sticks or bundles, heaps of cereals in totally manual and artisanal structures, have been replaced by regular and standardised shaped bales. The symmetries of the field, too perfect, have been ordering a landscape of fields made by imposing harvesters that swallow wheat, barley or oats ruthlessly and separate the grain of straw at unexpected speeds, for a few decades now. Nowadays, harvesting and baking have ceased to be a social event, and have become a routine of the productive cycle of the field. Its magic is lost, however, there is the consolation that the peasantry has also been relieved of very heavy and hard work.



GOLF







GOLF PLATJA DE PALS

Camí del Golf, 64. Platja de Pals - Tel. 972 66 77 39 17256 PALS (Baix Empordà)

http://www.golfdepals.com/

EMPORDÀ GOLF

Ctra. de Palafrugell a Torroella de Montgrí, s/n - Tel. 972 76 04 50 17257 GUALTA (Baix Empordà) http://www.empordagolf.com/

PGA GOLF DE CATALUNYA

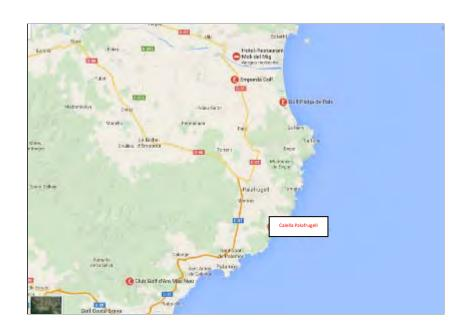
Ctra. N-II, Km 701 - Ap. Correos 17455 - Tel. 972 47 25 77 - 17455 CALDES DE MALAVELLA (La Selva) https://www.pgacatalunya.com/

CLUB DE GOLF COSTA BRAVA

Urbanització Golf Costa Brava (La Masia). Tel. 972 83 71 50 17246 SANTA CRISTINA D'ARO (Baix Empordà) http://www.golfcostabrava.com/

CLUB GOLF D'ARO

Urbanització Mas Nou, s/n Apt. correus 429 - Tel. 972 82 69 00 17250 PLATJA D'ARO (Baix Empordà) http://golfdaro.com/





Horse Riding







Escuela hípica Cami Pedregar, s/n **ESCLANYÀ** 649.85.74.17 - 670.25.58.98 www.hipicajmcaballero.com

Cavall de Troya

Granja escuela Carrer Solei, 5 **VALL-LLOBREGA** 658 51 73 68 - 699.94.93.41 www.cavalldetroya.com

Hípica Begur

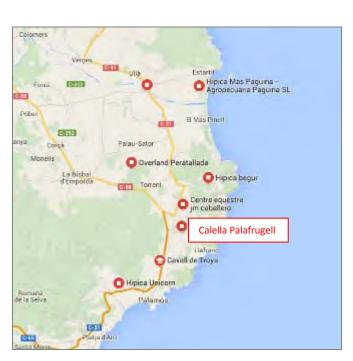
Servicio de paseo a caballo carretera GI-653, Km 1 **BEGUR** 650 32 38 49 www.hipicabegur.com





Overland Peratallada

Escuela hípica - **PERATALLADA**Camí de Peratallada a Sant Feliú de Boada, s/n
635 60 79 50
https://rjuliall.wixsite.com/overland









Platja de Castell

Tel: 638 952 529

https://www.kayakingcostabrava.com/

Platja de Tamariu

Tel: 669 160 395

https://www.kayakingcostabrava.com/

Platja de Tamariu

Tel: 696 02 72 03

https://www.touristservice.es/es

Platja de Canadell - Calella

Tel: 696 02 72 03

https://www.touristservice.es/es


Platja Aiguablava

Tel: 666 29 07 85

http://www.sablavakayaks.com/











COASTAL FOOTPATH

5

from Calella to Llafranc







Coastal footpath

Calella de Palafrugell to Llafranc

2'5 km – 30 minutes walking Easy level






Tres Pins a Far Sant Sebastià

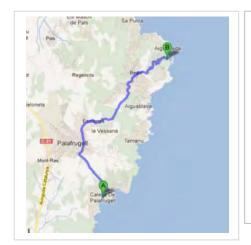
- 1. Punta de la Torre
- 2. Cala de la Marineda
- 3. Punta d'en Blanc
- 4. Venècia
- 5. Platja de Llafranc
- 6. Port de Llafranc
- 7. La Punta del Pinell
- 8. Mirador Joaquim Turró



BEGUR SA TUNA and AIGUAFREDA







Camping to Sa Tuna: 14 km

Coastal footpaths from Sa Tuna to Aiguafreda:

2,25 km –
40 minutes walking–
Easy level









Sa Tuna

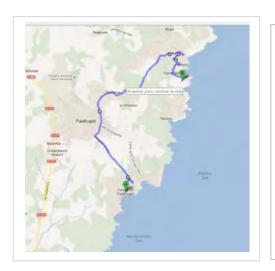


BEGUR



AIGUABLAVA- FORNELLS





Calella de Palafrugell to Aiguablava Beach: 12 km

Coastal footpath from Aiguablava to Platja Fonda:

2,5 km - 2 hours walking-Medium level





Aiguablava



Platja Fonda

Ronda



COASTAL FOOTPATH



From Calella to Platja del Golfet







Coastal footpath to platja del Golfet:

1,7 km – 30 minutes walking Medium level


Sant Roc al Golfet


- 1. Aigües Mortes
- 2. El Castellet d'en Niell
- 3. La Punta dels Forcats
- 4. La Roca vermella
- 5. Cala de la Font d'en Roques
- 6. Cala de la Font d'en Fina
- 7. L'Agulla del Golfet
- 8. Jardí Botànic de Cap Roig



BEGUR SA TUNA and AIGUAFREDA







Camping to Sa Tuna: 14 km

Coastal footpaths from Sa Tuna to Aiguafreda:

2,25 km –
40 minutes walking–
Easy level









Sa Tuna



PALAFRUGELL Scuba Diving







Our town is found in a area with a very rich and well-preserved seabed, which has converted it into the second most popular tourist destination for scuba diving in Catalonia.

The most attractive and interesting places for scuba diving in our area are:

La Sardana: Almost straight in front of El Cap Roig, for diving to depths of between 20 and 28 metres.

La Roca del Presidente (Tabal): In front of the Cala Gens. The seabed is made up of two small mountains, with depths of between 22 and 38 meters.

Formigues Islands: A very interesting place for scuba divers. The isles were witness to numerous naval battles, such as the one in the summer of 1285 in which the squadron of Pere el Gran, under the command of Admiral Roger de Llúria, won an outstanding victory by sinking and leaving the invading boats of the French king Felipe l'Ardit out of combat. There are also more modern remains that can still be admired, such as those of the cargo vessel Paz de Espalza, which sunk in Christmas 1921, at a depth of 15 metres.

El Foraio Aigua Xelida: Part of underwater mountain emerges from the water and then, gently and with narrow passages and caves, drops down to a depth of more than 40 meters.

La llosa the Cala Nova: Located in front of the Punta d'en Blanc. From a depth of 12 metres it goes down to 42 metres. The area is made up of several underwater ranges, with the splendour of the famous meadows with gorgonians.

Els Ullastres: These are three underwater mountains in the area of the Llafranc coast with the greatest relief. The largest, steepest one is the one furthest from land, and goes down to a depth of 54 metres.



PALAFRUGELL Scuba Diving Centers

CALELLA

POSEIDON DIVING

Platja del port Pelegrí, s/n - 17210 Calella Tel. 972 61 53 45 (April to October) - Tel. 972 83 31 54 (November to march)

Mòbil: 679 846765

https://www.poseidoncalella.com/

LLAFRANC

TRITON DIVING CENTER

Pl. dels Pins, s/n - 17211 Llafranc Tel. 620 53 00 36 https://www.tritonllafranc.com/es/

BARRACUDA DIVING CENTER

Camí de la Font d'en Xecu, 12 - 17211 Llafranc Tel. 666323974 http://www.barracudallafranc.com/

TAMARIU

STOLLIS CENTRO DE BUCEO Pg. del Mar, 26 - 17212 - Tamariu Tel. 972 62 00 35 - 628 591 350 https://stollis-divebase.eu/es/index.html





VIA VERDA



From Camping to Platja de Castell





The greenway is the most popular route because it is very easy, called Tren Petit. Unites Palafrugell and Mont-ras with Palamos and Playa de Castell.

Camping organizes weekly free of charge to its guests a family outing by bike to the beach Castell. If you want to cycle around on your own, ask for a booklet or roadbook at the reception of the campsite and follow the instructions.

From Camping to Platja de Castell by the Via Verda: 8 km







VIES BRAVES Calella and Tamariu

Vies braves is a public network of marine itineraries on the Costa Brava designed for sports, leisure and teaching activities.










CALELLA DE PALAFRUGELL



Sailing school



CLUB VELA CALELLA



For children and adults. All levels.



 ${\bf Information\ and\ bookings:}$

(+34) 972 614 619

www.clubvelacalella.cat



CATALUNYA Sant Jordi



On 23rd April Catalans celebrate the day of their patron saint, Saint George (Sant Jordi in Catalan), a mysterious brave knight who saved a princess from being devoured by a ferocious dragon. The day has evolved into the popular day of the rose and the book.

It is customary for men to give red roses to their beloved. The legend of Saint George has it that from the blood of the dragon a rose tree grew and that the knight picked a rose to give to the princess. There is documentary evidence of this tradition dating back to the 15thcentury, although at that time it was celebrated exclusively by the aristocracy. It has grown in popularity over the centuries to the point where today it can be stated that the diada is the real day of lovers in Catalonia.

This tradition has been happily joined by the celebration of the Day of the Book, much more recent but also very firmly established in Catalonia. In this case, women traditionally give a book to their beloved. In 1995, this ritual was consolidated when UNESCO declared 23rd April to be "World Book and Copyright Day".

Even though it normally falls on a working and school day, the Diada de Sant Jordi is declared a National Feast Day in Catalonia. The streets and squares are filled with people strolling among the flower and book stalls.







+ INFO: https://www.palafrugellcultura.cat/baixades/sj23plf_02_programa_okdigitalperaweb.pdf



WHITE SUMMER>

Palamós from 4 to 15 August 2023 from 18 to 24 h.





On August 4th-15th 2023 in Palamós, White Summer festival awaits you with the best version of our summer market, more than 20 open-air food options, the best established and up-and-coming musicians featuring in our concert schedule, guaranteed fun with family experiences, workshops and games and, to surprise you, a selection of performing arts which will complete your summer reel.





www.whitesummer.es



Park Aventura

5

Everest- Costa Brava

Carretera Santa Cristina d'ARO, 85 17249 Platja d'Aro, Girona

Telf: 972 468 124

<u>info@everest-costabrava.com</u> <u>www.everest-costabrava.com</u>

Costa Brava - Parc d'aventura Pals

Camí del Bernegar S/N, 17256 Masos de Pals (Girona)

Platja d'aro

Bosc del Mas Candell S/N, 17249 Platja d'Aro, (Girona) Telf 972 113 443/627 317 914

www.costabravaparcaventura.com info@costabravaparcaventura.com




















Water Park Water Games



Pals: 24 KM

Sant Antoni de Calonge: 18 KM



Schedule and Prices

- From 15 june
- Monday to Sunday from 10:00 a.m. to 7:00 p.m.
- Every 1/2 hour from 10:00 a.m. to 7:00 p.m.

https://www.parques-acuaticos.es/

• Ticket: 1 hour € 12/1 day € 25